

Planning Committee A

To be held on 1st December 2022 at 4:30pm

22/01844/FULM - Land To The East Of Middlewood Close, Rufforth, York

Erection of 21no. Dwellings and associated works (resubmission)



Existing Entrance from Middlewood Close





Existing Field track and boundary to School field





Middlewood Close back toward Wetherby Road



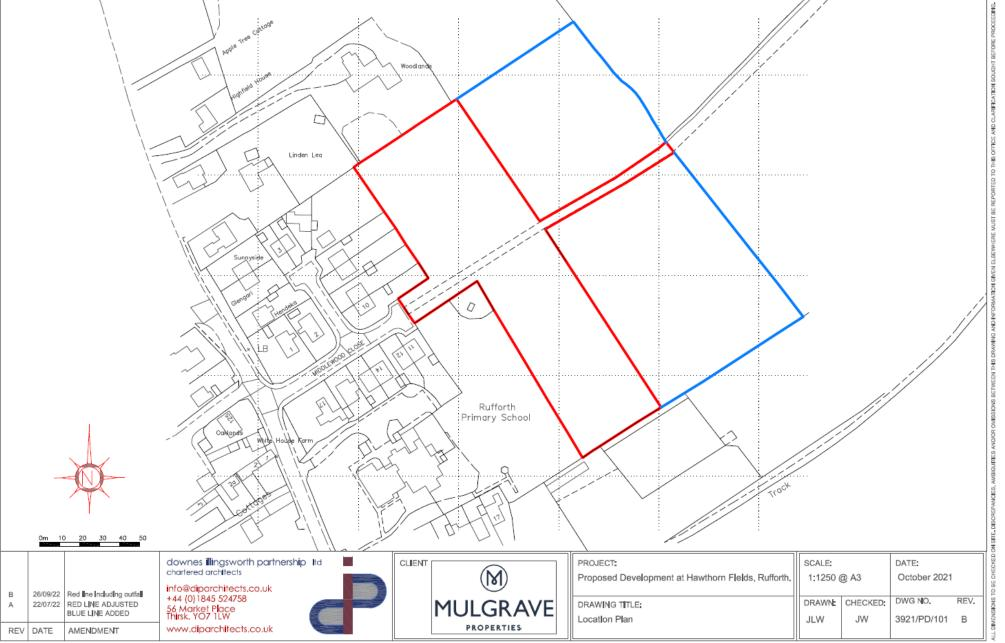


Extract Proposals Map from DLP 2018 – showing H38 allocation and GB Boundaries around Rufforth





Site Location Plan





Proposed Site Layout Plan

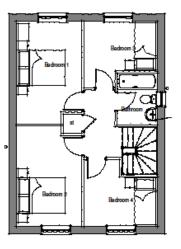


Streetscene Plan






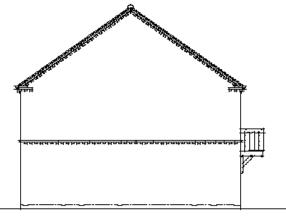
Proposed Plans – Farnham Housetype



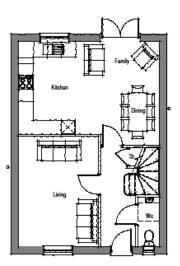
First Floor Plan

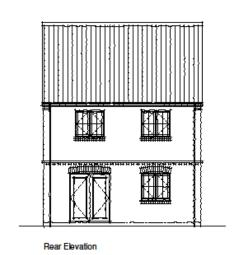


Front Elevation



Side Elevation





Side Elevation

Ground Floor Plan







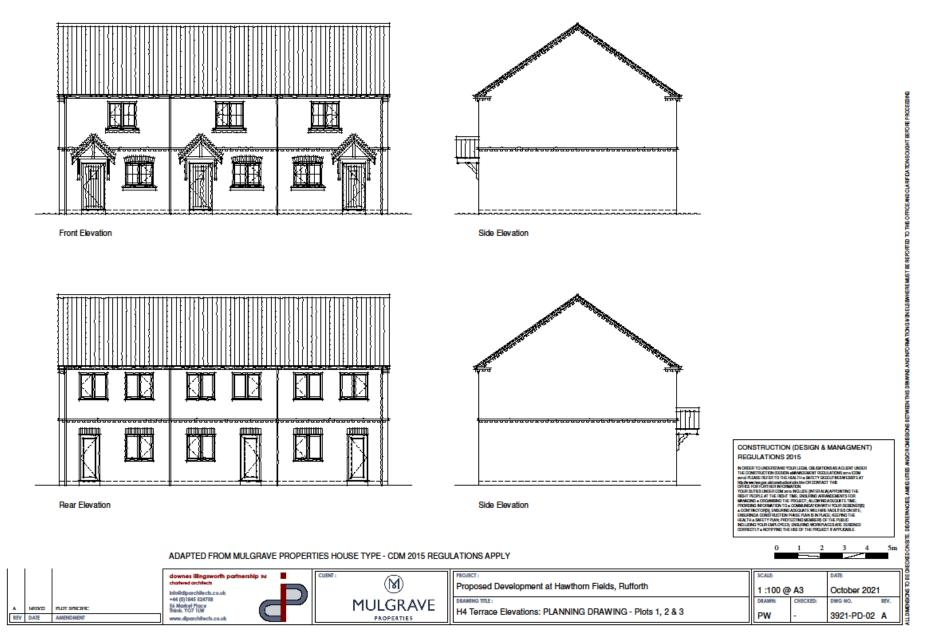




_		_			
l			SCALE		
١	Proposed Development at Hawthorn Fields, Rufforth	1 :100 @ A3			
l			DRAWN:	CHECKED:	
	FARNHAM Type Planning Drawing (as) - Plots 7		JW	-	

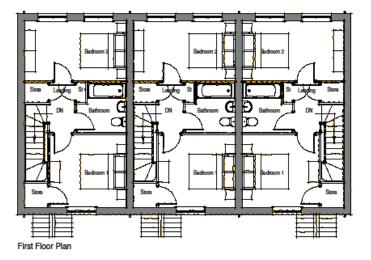
January 2022

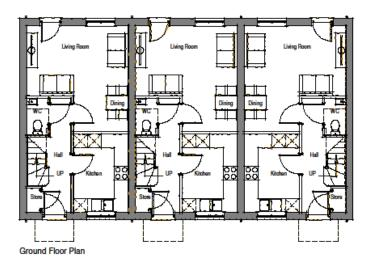
Proposed Elevations – H4 Terrace





Proposed Plans – H4 Terrace







ADAPTED FROM MULGRAVE PROPERTIES HOUSE TYPE - CDM 2015 REGULATIONS APPLY



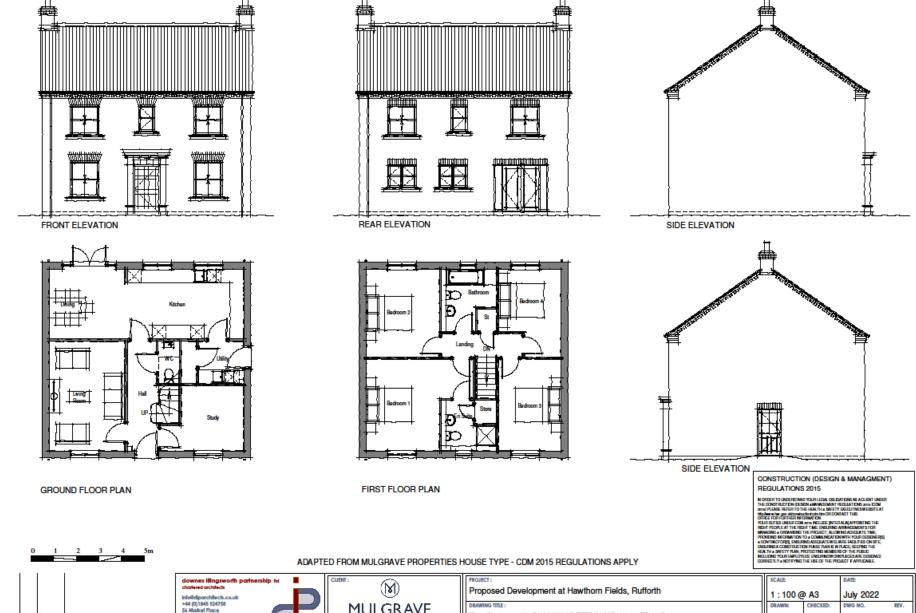
Proposed Plans -Ashby and Hawthorn Semi Housetype



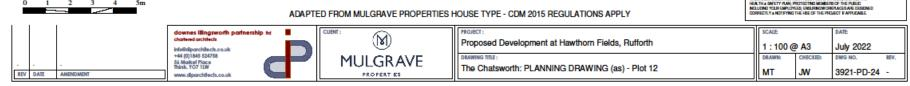




Proposed Plans – **Chatsworth House** type







Proposed Elevations TCB Barn (op)









I	PROJECT:	III	SCALE		DATE
	Proposed Development at Hawthorn Fields, Rufforth		1:100@	October 2	
II	DRAWING TITLE:	Ш	DRAWN:	CHECKED:	DWG NO.
	TCB Barn Elevations and Sections: PLANNING DRAWING (op)		JLW	JW	3921-PD-
æ		1			

Proposed Landscaping (Extract)



